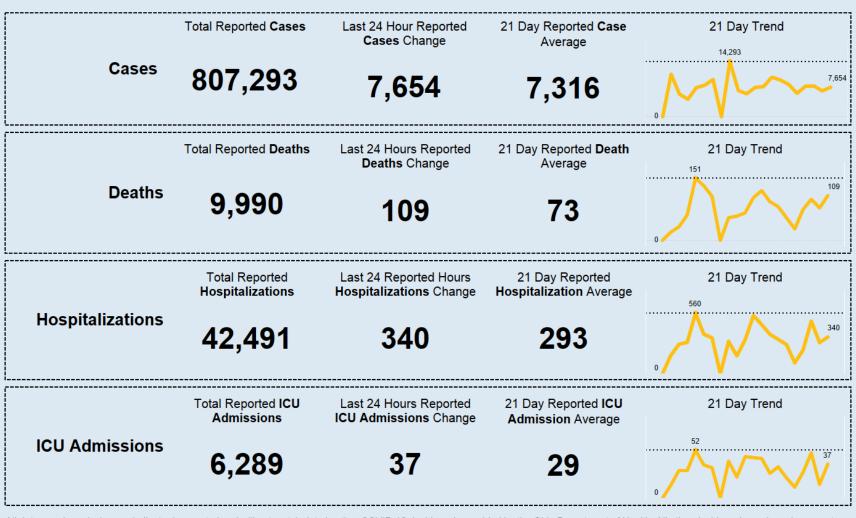


Last Updated: 01-14-21



All dates are based when an indicator is reported and will not match data in other COVID-19 dashboards provided by the Ohio Department of Health. All other dashboards are based on onset date, date of hospitalization, or date of death.

Note: Totals include Confirmed and CDC Expanded Case Definition (Probable)



All 88 Ohio Counties Ranked by Highest Occurrence COVID-19 Cases

The 14-day period used for this table covers data from Dec. 30 to Jan. 12. The data were pulled on Jan. 13 and exclude incarcerated individuals.

Shaded counties meet the Centers for Disease Control and Prevention definition of "high incidence" of COVID-19.

								id i revention				2.7.1			
COUNTY	Cases Per 100K (12/30 to 01/12)	Case Count (12/30 to 01/12)	POPULATION	COUNTY	Cases Per 100K (12/30 to 01/12)	Case Count (12/30 to 01/12)	POPULATION	COUNTY	Cases Per 100K (12/30 to 01/12)	Case Count (12/30 to 01/12)	POPULATION	COUNTY	Cases Per 100K (12/30 to 01/12)	Case Count (12/30 to 01/12)	POPULATION
Shelby	1,092.8	531	48,590	Clinton	819.7	344	41,968	Auglaize	731.6	334	45,656	Belmont	652.2	437	67,006
Monroe	1,069.3	146	13,654	Sandusky	818.6	479	58,518	Summit	724.8	3,921	541,013	Medina	647.6	1,164	179,746
Brown	1,061.4	461	43,432	Logan	812.3	371	45,672	Madison	722.1	323	44,731	Hancock	642.6	487	75,783
Clermont	1,052.7	2,173	206,428	Clark	804.7	1,079	134,083	Perry	719.5	260	36,134	Tuscarawas	615.3	566	91,987
Fayette	1,048.2	299	28,525	Seneca	801.0	442	55,178	Morrow	716.1	253	35,328	Darke	606.5	310	51,113
Pickaway	1,024.7	599	58,457	Crawford	792.9	329	41,494	Butler	715.4	2,741	383,134	Geauga	604.4	566	93,649
Muskingum	999.8	862	86,215	Scioto	792.7	597	75,314	Franklin	704.9	9,282	1,316,756	Mahoning	602.6	1,378	228,683
Warren	983.4	2,307	234,602	Montgomery	792.0	4,211	531,687	Adams	704.0	195	27,698	Defiance	601.3	229	38,087
Delaware	920.8	1,926	209,177	Carroll	784.0	211	26,914	Putnam	702.9	238	33,861	Knox	598.5	373	62,322
Huron	909.6	530	58,266	Stark	779.0	2,887	370,606	Paulding	701.6	131	18,672	Van Wert	590.6	167	28,275
Jackson	907.0	294	32,413	Lorain	774.0	2,398	309,833	Fulton	700.3	295	42,126	Morgan	558.3	81	14,508
Lawrence	896.4	533	59,463	Ross	773.5	593	76,666	Jefferson	699.6	457	65,325	Meigs	550.1	126	22,907
Miami	880.5	942	106,987	Hamilton	769.9	6,294	817,473	Guernsey	697.1	271	38,875	Athens	541.9	354	65,327
Fairfield	875.8	1,380	157,574	Allen	767.9	786	102,351	Williams	695.0	255	36,692	Wayne	532.4	616	115,710
Licking	864.0	1,528	176,862	Harrison	764.6	115	15,040	Noble	686.4	99	14,424	Mercer	529.5	218	41,172
Greene	858.3	1,450	168,937	Richland	763.5	925	121,154	Ottawa	683.5	277	40,525	Hocking	523.6	148	28,264
Highland	848.0	366	43,161	Lake	762.5	1,755	230,149	Cuyahoga	673.4	8,317	1,235,072	Pike	478.9	133	27,772
Henry	848.0	229	27,006	Ashland	761.0	407	53,484	Washington	671.0	402	59,911	Gallia	468.3	140	29,898
Champaign	835.8	325	38,885	Union	754.4	445	58,988	Portage	667.8	1,085	162,466	Trumbull	460.7	912	197,974
Erie	830.8	617	74,266	Vinton	741.3	97	13,085	Columbiana	667.4	680	101,883	Ashtabula	389.8	379	97,241
Wood	826.3	1,081	130,817	Hardin	733.3	230	31,365	Marion	660.6	430	65,093	Coshocton	382.5	140	36,600
Wyandot	822.2	179	21,772	Lucas	732.1	3,136	428,348	Preble	658.0	269	40,882	Holmes	343.5	151	43,960





coronavirus.ohio.gov

Ohio Public Health Advisory System

LEVEL 1

Public Emergency

Active exposure and spread.

LEVEL 2

Public Emergency

Increased exposure and spread.

LEVEL 3

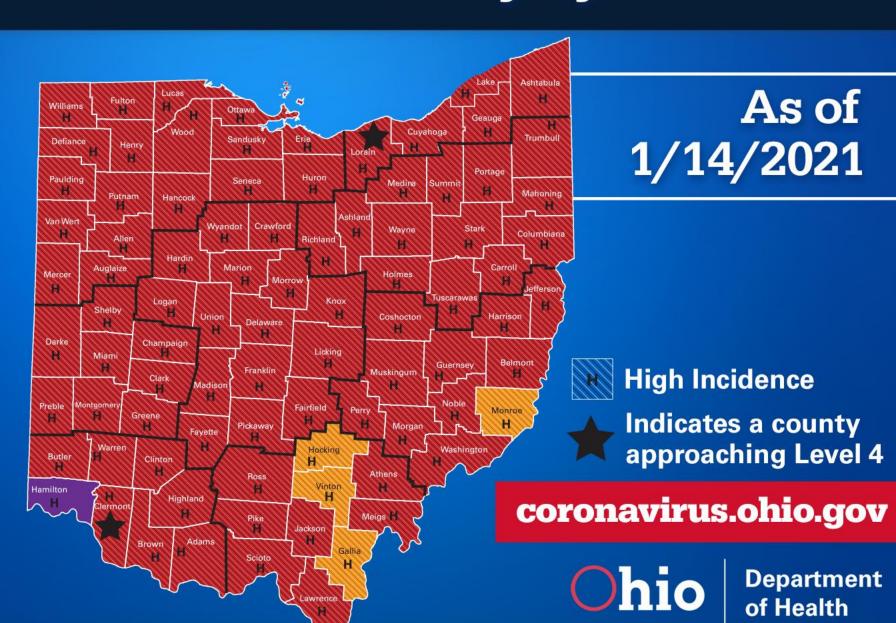
Public Emergency

Very high exposure and spread.

LEVEL 4

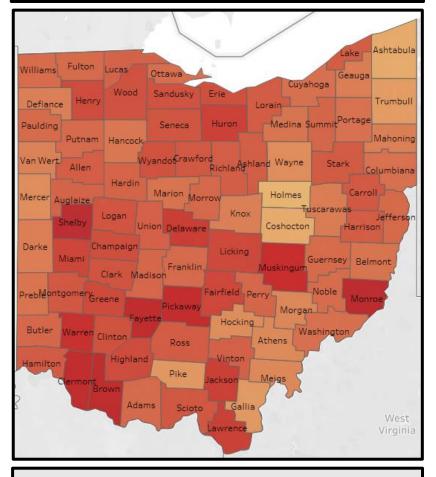
Public Emergency

Severe exposure and spread.



Key Measures

Incidence—Cases per 100,000 Residents Over 2 Weeks

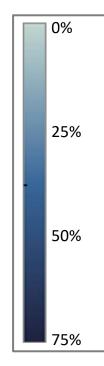


Statewide Average: 739.8

Last Week: 656.6

Regional COVID-19 ICU Utilization





Statewide Average: 26.8%

Last Week: 28.8%

0

500

1,000

1,500

State of Ohio | COVID-19 Vaccine Administration Locations

Name	County		Zipcode		
(All) ▼	(All)	•	(All)	•	

Name	Address	County Phone		Web Site	
Ashland County Health Department	1763 State Route 60 Ashland, OH 44805	Ashland	(419) 282-4232	http://ashlandhealth.com	
Ashtabula City Municipal Building	4717 Main Ave Main level/Council Chambers	Ashtabula	(440) 992-7123	http://www.cityofashtabula.com/health-department	
Ashtabula County Health Department	12 West Jefferson Street Jefferson, OH 44047	Ashtabula	(440) 576-3023	http://www.ahstabulacountyhealth.com	
Ashville Apothecary	3400 St Rt 752 Ashville, OH 43103	Pickaway	(740) 983-2501	http://www.apothecary-rx.com	
Athens City-County Health Department	278 West Union St. Athens, OH 45701	Athens	(740) 592-4431	http://athenspublichealth.org	
Atrium Medical Center	1 Medical Center Dr Middletown, OH 45005	Warren	(937) 208-6416	http://www.premierhealth.com/vaccine	
Auglaize County Health Department	813 Defiance Street Wapakoneta, OH 45895	Auglaize	(419) 738-3410	http://www.auglaizehealth.org	
Aultman Alliance Community Hospital	200 E. State St. Alliance, OH 44601	Stark	(330) 596-6000	http://aultmanalliance.org	
Aultman Hospital	2600 6th St. SW Canton, OH 44710	Stark	(330) 363-6400	http://www.aultman.org	
Aultman Orrville Hospital	832 South Main Street	Wayne	(330) 363-6400	http://www.aultmanorrville.org	